Current Population

Bethlehem, Connecticut

3,433

General

ACS, 2015–2019	Bethlehem	State
Land Area mi ²	19	4,842
Population Density people per mi ²	177	738
Number of Households	1,204	1,370,746
Median Age	44.9	41.0
Median Household Income	\$98,409	\$78,444
Poverty Rate	5%	10%

Economy

Top Industries

CT Department of Labor, 2019	Employment	Employers	Av. Wages
1 Construction	117	24	\$54,645
2 Local Government	70	8	\$51,461
3 Retail Trade	42	6	\$21,708
4 Admin. & Support & Waste Mgmt	40	13	\$34,023
5 Other Services (ex Public Admin.)	33	17	\$32,725
All Industries	814	114	\$45,377

SOTS Business Registrations

Secretary of the State, June 2021

Total .	Active Busine	esses		445			
New E	Business Reg	gistratio	ns by Year				
2001	23	2006	24	2011	12	2016	22
2002	38	2007	32	2012	24	2017	23
2003	32	2008	28	2013	30	2018	29
2004	34	2009	24	2014	29	2019	30
2005	30	2010	18	2015	30	2020	24

Key Employers

Data from municipalities, 2021

- Regional School District 14
- 2 Woodhall School
- 3 Wellspring
- 4 Newport Academy
- 5 True Value

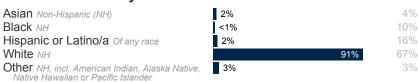
Demographics

ACS. 2015-2019

Age Distribution

•			
Under 10	307	9%	11%
10 to 19	574	17%	13%
20 to 29	306	9%	13%
30 to 39	325	9%	12%
40 to 49	378	11%	13%
50 to 59	543	16%	15%
60 to 69	638	19 ⁰	% 12%
70 to 79	204	6%	7%
80 and over	158	5%	5%

Race and Ethnicity



Language Spoken at Home Bethlehem

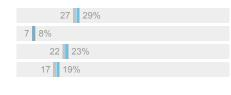
English Spanish

0 12% Bethlehem State

State

Educational Attainment

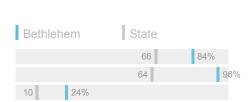
High School Diploma Only Associate Degree Bachelor's Degree Master's Degree or Higher



Housing

Median Home Value Median Rent Housing Units

Owner-Occupied Detached or Semi-Detached Vacant



\$275,400

1,516,629

\$1,180

Schools

CT Department of Education, 2020-21

School Districts	Available Grades	Total Enrollment	Pre-K Enrollment	4-Year Grad Rate (2018-19)
Regional School District 14	PK-12	1,580	32	97%
Statewide	-	513,079	15,300	88%

Smarter Balanced Assessments Met or exceeded expectations, 2018/19

	iviatn	ELA
Regional School District 14	51%	62%
Statewide	48%	56%

\$328,500

\$1,391

1,577







Current Population

3,433

Bethlehem, Connecticut

Labor Force

CT Department of Labor, 20

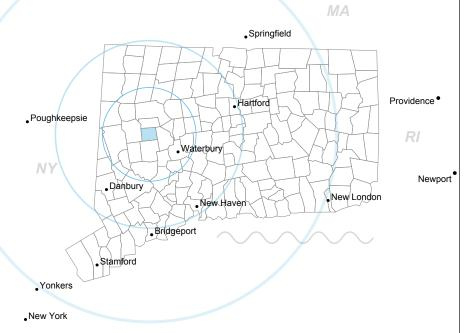
Employed Unemployed

Unemployment Rate Self-Employment Rate* *ACS, 2015–2019 Bethlehem State

1,770 1,724,621

117 148,010

Catchment Areas of 15mi, 30mi, and 60mi



Access

ACS, 2015-2019

Mean Commute Time Pre-Covid
No Access to a Car
No Internet Access

Commute Mode

Public Transport
Walking or Cycling
Driving
Working From Home Pre-Covid

Public Transit

CT*transit* Service
Other Public Bus Operations
Train Service

3 3% 5 6%

Bethlehem

28 min

1 9%

0 5%

12 12%

State

26 min

Fiscal Indicators

CT Office of Policy and Management, SFY 2017-18

Municipal Revenue

Total Revenue	\$11,398,555
Property Tax Revenue	\$9,558,245
per capita	\$2,779
per capita, as % of state av.	92%
Intergovernmental Revenue	\$1,353,805
Revenue to Expenditure Ratio	123%

Boston*

Municipal Expenditure

Total Expenditure	\$9,292,764
Educational	\$6,868,828
Other	\$2,423,936

Grand List

Equalized Net Grand List	\$512,397,019
per capita	\$149,736
per capita, as % of state av.	97%
Comm./Indust. Share of Net Grand List	7%

Actual Mill Rate	25.38
Equalized Mill Rate	18.56

Municipal Debt

Moody's Rating

Total Indebtness \$5,037,346

per capita \$1,472

per capita, as % of state av. 57%

as percent of expenditures 54%

Annual Debt Service \$0 as % of expenditures 0%



Search AdvanceCT's **SiteFinder**, Connecticut's most comprehensive online database of available commercial properties. ctdata.org/sitefinder

About Town Profiles

The Connecticut Town Profiles are two-page reports of demographic and economic information for each of Connecticut's 169 municipalities. Reports for 2016-2019 are available from profiles.ctdata.org.

Feedback is welcome, and should be directed to info@ctdata.org.

These Profiles can be used free of charge by external organizations, as long as *AdvanceCT* and *CTData Collaborative* are cited. No representation or warranties, expressed or implied, are given regarding the accuracy of this information.





